REDISCOVERY OF *ERIOGONUM HEERMANNII* VAR. *ARGENSE* IN SOUTHEASTERN ARIZONA

TEAGUE EMBREY

Tucson, Arizona 85701 teague84@hotmail.com

ABSTRACT

Eriogonum heermannii var. *argense* (M.E. Jones) Munz has been rediscovered in southeastern Arizona on limestone in the Empire Mountains. It is probably the same locality from which Marcus Jones collected the same entity in 1903.

At the end of August 1903, geologist and botanist Marcus E. Jones headed southward on horse and wagon from Oracle, Arizona, and travelled to Fort Huachuca, arriving roughly four days later, as indicated by dates on his collections (Jones 1965; SEINet 2020). On the last day of August, en route to Fort Huachuca, he collected approximately 50 specimens from a locality "8 miles south of Vail," according to specimen label data (SEINet 2020). Until now, the exact collection location has been unclear. However, looking at the list of collected plants, most are calciphiles with affinities to the Chihuahuan Desert. Several of the species (e.g., Sageretia wrightii, Frangula californica, Anoda abutiloides, Mandevilla brachysiphon) are uncommon in the Vail area but generally found further south in the Santa Rita and Empire Mountains.

Of particular note is his collection of *Eriogonum heermannii* var. *argense* (M.E. Jones) Munz (*Jones s.n.*, 1903-08-31, DS, POM, US) — identified by Jones as *E. plumatella* but annotated by James Reveal in 1981 as *E. apachense* (Figure 1). Reveal later (2005) incorporated *E. apachense* into the variable and wide-ranging *E. heermannii* var. *argense*.

The Jones specimen has perplexed many botanists, as the given locality is long-disjunct from other populations. Disjuncts for numerous plant species have been well documented throughout Arizona, mostly occurring on limestone or limestone-derived soils (Tertiary lacustrine deposits) (Anderson 1996, 2011). A disjunct population of *E. heermannii* var. *argense* near Bylas, Arizona, occurs on lacustrine limestone deposits, and plants are found further north on the Verde Formation, another limestone-derived soil.

An annotation by Thomas Kearney (no date recorded) of the Jones specimen at US noted the following: "Is there not an error in locality? The plant is more likely to have come from northern Arizona." In the two published editions of the *Arizona Flora*, the Jones specimen was noted as "The locality as stated is almost certainly erroneous" (Kearney & Peebles 1951; Kearney et al. 1960). The disjunct plants found near Bylas and in the Verde Valley were not known at the time, and so Kearney's observation was not entirely unfounded.

In 1984, John Anderson apparently searched for Jones's collection site on the Pantano Formation, which outcrops east of Vail, there finding plants later described as *Eriogonum terrenatum* (Reveal 2004; Anderson 2007). However, additional species collected by Jones on the same day in 1903 indicate that the area where Anderson encountered *E. terrenatum* was not an appropriate area to search (and indeed is due east of Vail, not south), as many of those collected by Jones do not occur there (SEINet 2020).

In Reveal's FNA treatment for *Eriogonum heermannii* var. *argense* (2005), he wrote, "A population near Vail ... sampled by M.E. Jones in 1903 (DS, POM, US) has not been rediscovered, although the variety is known from Pueblo Canyon in the Sierra Ancha (*Wagner 320*, DUKE)."



Figure 1. Specimen of *E. heermannii* var. *argense* collected by M.E. Jones in 1903. Note annotations by Kearney and Reveal. Image courtesy Smithsonian Institute.

Using the floristic and geologic affiliations for other specimens collected by Jones from the same location as his *Eriogonum heermannii* specimen (see Appendix) and a historical map from 1905, a few areas in the vicinity of Vail were selected and surveyed in late November and early December 2020 (Figure 2). A population of *E. heermannii* was found growing on the Paleozoic Concha Limestone (Ferguson et al. 2019). (Figs. 3-6). This population is now the southernmost locality known for the species and is disjunct from the Bylas plants by roughly 91 miles (146 km) to the southwest (Figure 7).

Voucher specimen. Arizona. Pima Co.: Low limestone hills on NW end of Empire Mountains, just E and above Davidson Wash, plants growing from crevices in limestone bedrock, Chihuahuan Desert scrub with *Fouquieria splendens*, *Larrea tridentata*, *Ayenia* sp., *Condalia warnockii*, *Dalea formosa*, 31.940251, -110.644889, 1176 m, 3 Dec 2020, *Embrey 380* (ARIZ).

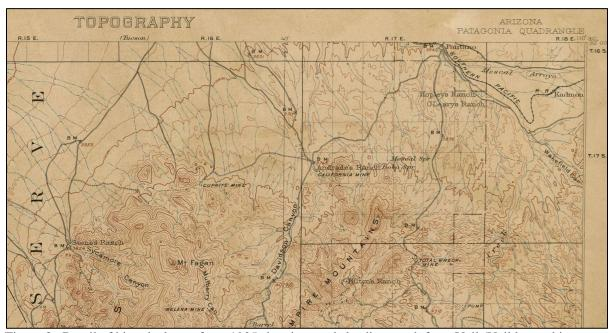


Figure 2. Detail of historical map from 1905 showing roads leading south from Vail (Vail located just north-northwest of the map boundary). As part of this effort, the areas of Stone's Ranch and the historic Total Wreck Mine were also surveyed.

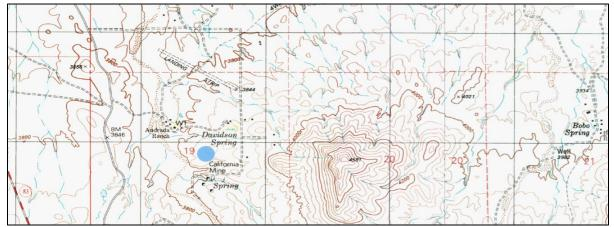


Figure 3. Location of rediscovered *Eriogonum heermannii* var. *argense*. From Vail, it is roughly 8 miles via the Old Sonoita Highway.

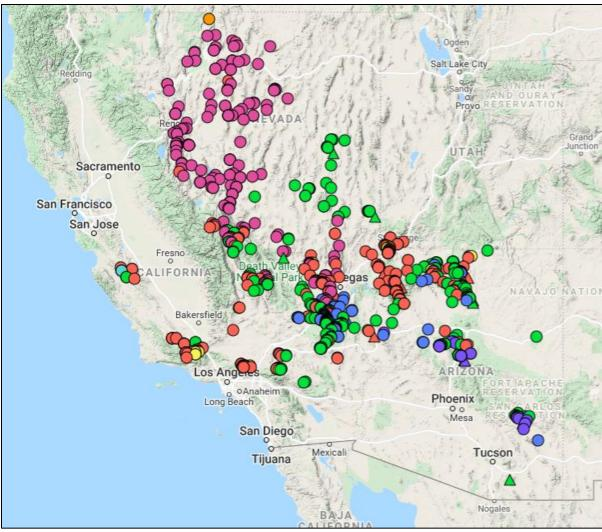


Figure 7. Current known distribution of *Eriogonum heermannii* (includes all varieties). Green triangle denotes rediscovered locality.



Figure 4. *Eriogonum heermannii* var. *argense*. Mount Fagan (Santa Rita Mountains) is seen in the background.



Figure 5. Habitat of *Eriogonum heermannii* var. argense (plant in the foreground).



Figure 6. Close-up of *Eriogonum heermannii* var. *argense* inflorescences.

ACKNOWLEDGEMENTS

I thank Guy Nesom for reviewing this manuscript.

LITERATURE CITED

- Anderson, J. 1996. Floristic patterns on Late Tertiary lacustrine deposits in the Arizona Sonoran Desert. Madroño 43: 255–272.
- Anderson, J. 2007. A tale of two wild buckwheats (*Eriogonum* subgenus *Eucycla* (Polygonaceae)) from southeastern Arizona. Pp. 1–7, <u>in</u> P. Barlow-Irick, J. Anderson, and C. McDonald (tech eds.). Southwestern Rare and Endangered Plants. Proceedings of the Fourth Conference; March 22-26, 2004; Las Cruces, New Mexico. RMRS-P-48CD. Fort Collins, CO: U.S. Dept. of Agriculture, Forest Service, Rocky Mountain Research Station.
- Anderson, J. 2011. Further floristics on Late Tertiary lacustrine deposits in the southern Arizona deserts. Madroño 58: 123–128.
- Ferguson, C.A., A. Youberg, W.G. Gilbert, T.R. Orr, S.M. Richard, and J.E. Spencer. 2019. Geologic Map of the Mount Fagan 7.5' Quadrangle, Eastern Pima County, Arizona: Arizona Geological Survey Digital Geologic Map 11; 1:24,000 Scale.
- Jones, M.E. 1965. Botanical exploration of Marcus E. Jones, 1876 to 1919: An autobiographical account. Leafl. W. Bot. 10: 193–236.
- Kearney, T.H. and R.H. Peebles. 1951. Arizona Flora. Univ. of California Press, Berkeley.
- Kearney, T.H., R.H. Peebles, and collaborators. 1960. Arizona Flora. Second edition with supplement by J.T. Howell, E. McClintock, and collaborators. Univ. of California Press. Berkeley, California.
- Reveal, J.L. 2004. New entities in *Eriogonum* (Polygonaceae: Eriogonoideae). Phytologia 86: 121–159.
- Reveal, J.L. 2005. *Eriogonum*. <u>In</u> Flora of North America North of Mexico, Vol. 5. Oxford Univ. Press, New York and Oxford.
- SEINet Portal Network. 2020. http://swbiodiversity.org/seinet/index.php Accessed 7 December 2020. U.S. Geological Survey. 1905. Arizona: Patagonia Quadrangle; 1:125,000 Scale. Public Domain. Courtesy of the Univ. of Texas Libraries, Univ. of Texas at Austin. https://legacy.lib.utexas.edu/maps/topo/arizona/pclmaps-topo-az-patagonia-1904.jpg

Appendix

The following collections by M.E. Jones on 31 Aug 1903 probably are from the Empire Mountains locality noted above for *Eriogonum heermannii*.

Lippia wrightii RSA0111747
Helianthus petiolaris subsp. petiolaris RSA
Tetraclea coulteri RSA0061861
Hedyotis sp. RSA0096153
Euphorbia pediculifera RSA0046313
Boerhavia scandens RSA0064725
Menodora scabra RSA0109466
Echinopepon wrightii RSA0045738
Talinum sp. RSA0111245
Croton sp. RSA0002665
Notholaena cochisensis RSA0109757

Thamnosma texana RSA0101971

Acacia constricta RSA0048962

Apodanthera undulata RSA0045713

Euphorbia florida RSA0046344

Clematis drummondii RSA0082355

Apodanthera undulata RSA0045709

Hedeoma nana RSA0061614

Echinopepon wrightii RSA0045735

Chamaesaracha sordida RSA0111497

Euphorbia pediculifera RSA0046319

Eriogonum abertianum RSA0069026

Boerhavia purpurascens RSA0064783

Condalia warnockii RSA0086105

Boerhavia erecta RSA0064771

Thamnosma texana RSA0101996

Ipomoea leptotoma RSA0043839

Verbena neomexicana RSA0111565

Ipomoea leptotoma RSA0043837

Anoda abutiloides RSA0062122

Apodanthera undulata RSA0045716

Dalea albiflora RSA0053181

Ditaxis neomexicana RSA0048809

Dalea pogonathera RSA0053221

Ipomopsis longiflora subsp. australis RSA0069147

Rivina humilis RSA0086220

Abutilon parvulum RSA0062180

Manihot angustiloba RSA0046485

Abutilon mollicomum RSA0062253

Cissus trifoliata RSA0071329

Sageretia wrightii RSA0086168

Eriogonum deflexum RSA0071675

Polanisia trachysperma RSA0041059

Dalea formosa RSA0053240

Dalea wrightii RSA0053153

Condalia warnockii RSA0086104

Rhamnus californica subsp. ursina RSA0086169

Eriogonum apachense RSA0075290

Croton corymbulosus UTC00175559

Telosiphonia brachysiphon ARIZ

Euphorbia pediculifera ARIZ84421

Bouteloua eriopoda MO2497418

Erioneuron avenaceum var. avenaceum MO2564190

Talinum aurantiacum NY01268779

Croton sp. RM113409

Dalea formosa HUH01885470

Dalea pogonathera HUH01921219